Queen Ka'ahumanu Highway Widening, Phase 2

Kealakehe Parkway to Keahole Airport Road

August 25, 2015









Meeting Objectives

- Project Status
- Project Design Overview
- What to Expect During Construction
- Public Information Program
- Questions and Answers











Project Status

- Section 106 Consultations Completed
- Section 106 MOA Signed and Accepted
- Section 4f Evaluation Accepted
- SHPD Review Letter Issued
- All Required Project Permits Issued
- 100% Design Plans Finalized
- NTP for 9/1/15 Start of Construction Issued
- South Segment Redesign to Avoid Historic Sites 80% Complete











Project location





STATE OF HAWAII Department of Transportation



GOODFELLOW BROS., INC. GENERAL CONTRACTOR

ESTABLISHED 1921-

Overview

- Project Highlights
 - Six Signalized Intersections
 - Highway Lighting at Intersections
 - Culvert Extensions
 - Landscaping
 - Utility Relocations









Overview Continued

Private Developer and County Participation

- Hulikoa Intersection
- Improved Water System
- Improved Sewer Utilities

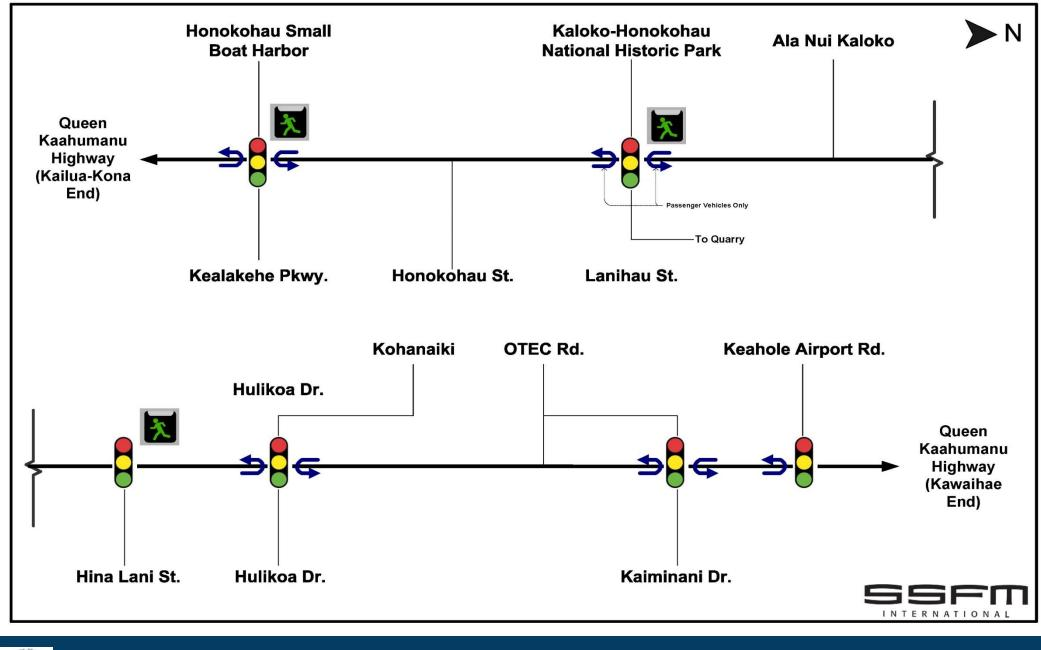








Improved Traffic Flow









GOODFELLOW BROS., INC.

Design Highlights

- All pavement will be asphalt
- Traffic signals will be equipped with video cam capabilities
- Traffic signals will be interconnected and coordinated for maximum traffic flow
- Street lights spacing will be increased from 90 to 120 ft
- All street light will be LED technology providing a 50% savings in energy cost
- 8 -10 feet wide shoulders for bicycles
- Pedestrians crossing provided at three intersections

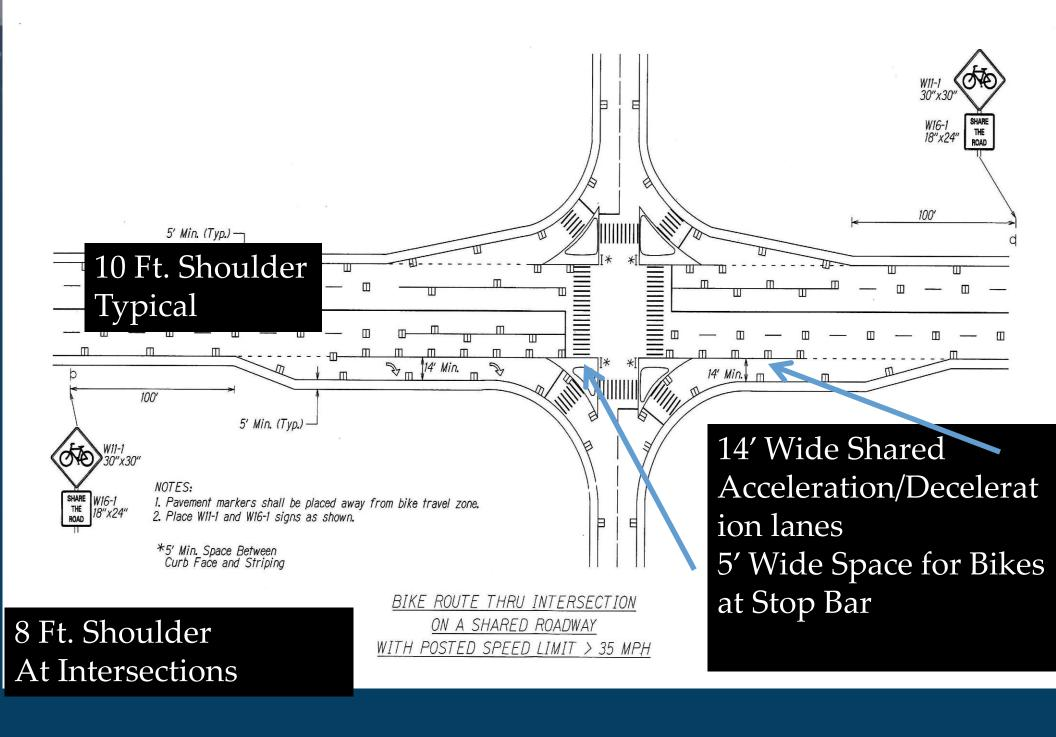








DFFLLOW BROS









GOODFELLOW BROS., INC.

What to Expect During Construction

- 15 20 Trucks Hauling Materials During Day Time Only
 - Up to 6 Days a Week for First Year
 - When Paving After That
- Limited Night Work on Intersections and Water Line Connections
- Lower Speed Limit (35 MPH)
- Always at Least One Lane in Each Direction











Truck Crossings



- Most Significant Traffic Impact During Construction
- Slow Trucks Entering or Exiting Highway Ahead
- See Website Traffic Control Page for Traffic Control Updates











Minimize Impact on Traffic

- Work Zones Kept Separate from Traffic Lanes
- Temporary Lane Shifts at Side Streets to Maintain Two-Way Traffic
- Maintain Existing Access and Turning Movements until Completion – NELHA
- Maintain Paved Shoulders for Bicycles During Construction
- Maintain Existing Pedestrian Crossings
- Flaggers and Police Officers to Direct Traffic When Necessary











Minimizing Other Impacts

- Minimal Night Work at Intersections and Utility Connections
- No Adverse Impacts to Ironman Triathlon
- Pro-Active Communication with Community
- Project Will be Built in Five Stages

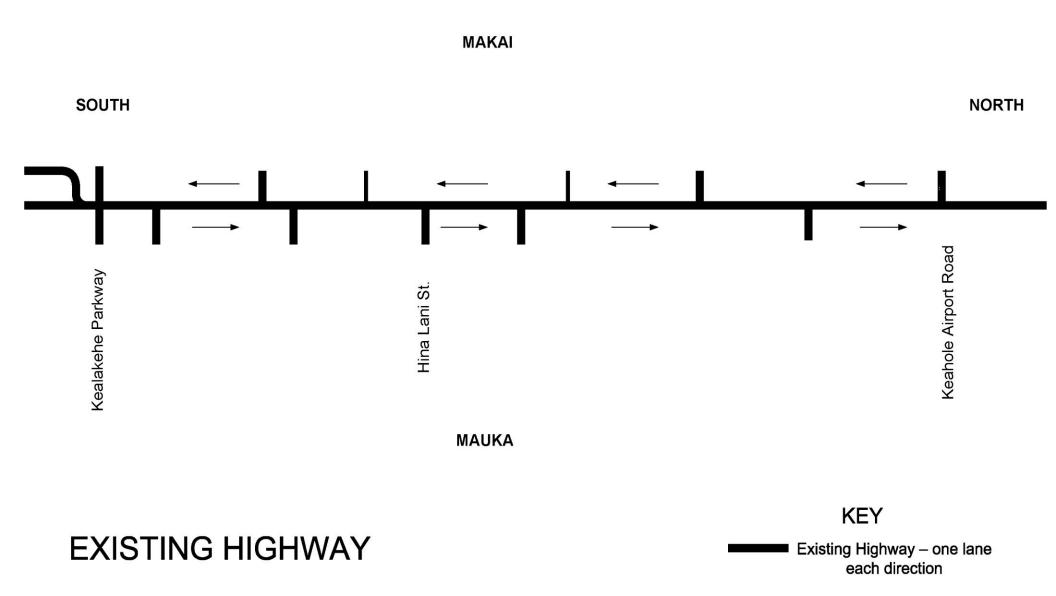












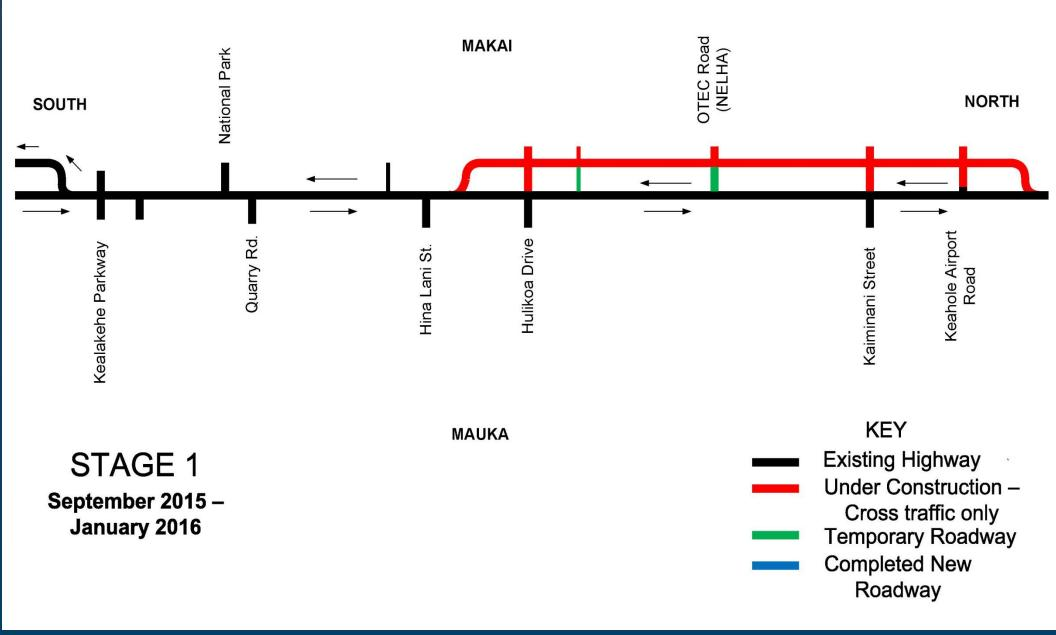
STATE OF HAWAII Department of Transportation





GOODFELLOW BROS., INC.

ESTABLISHED 1921





STATE OF HAWAII Department of Transportation





GOODFELLOW BROS., INC.



– July 2016

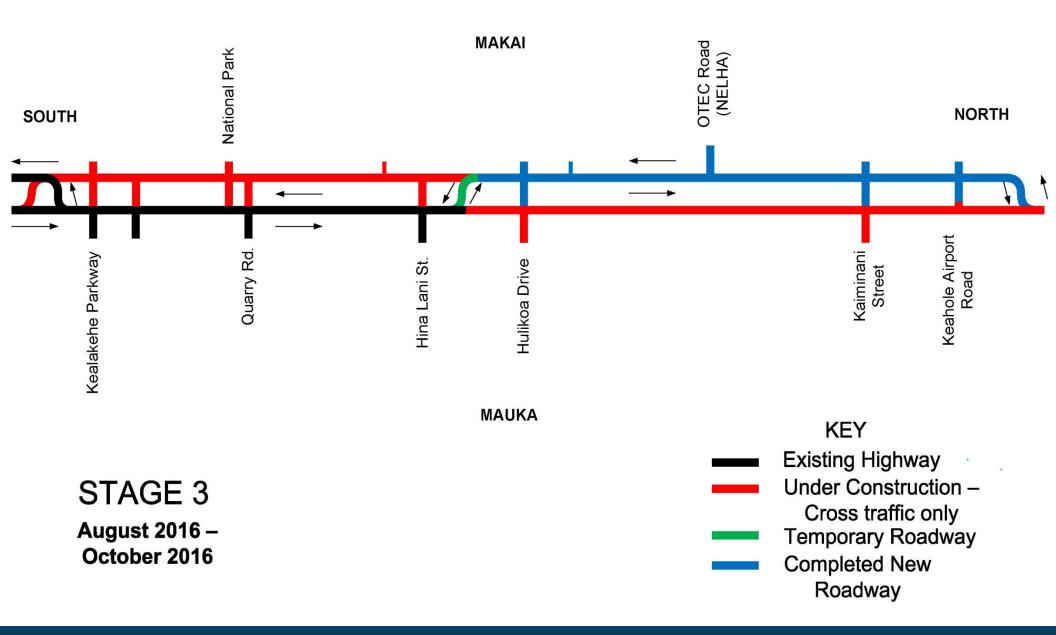


STATE OF HAWAII Department of Transportation





GOODFELLOW BROS., INC.





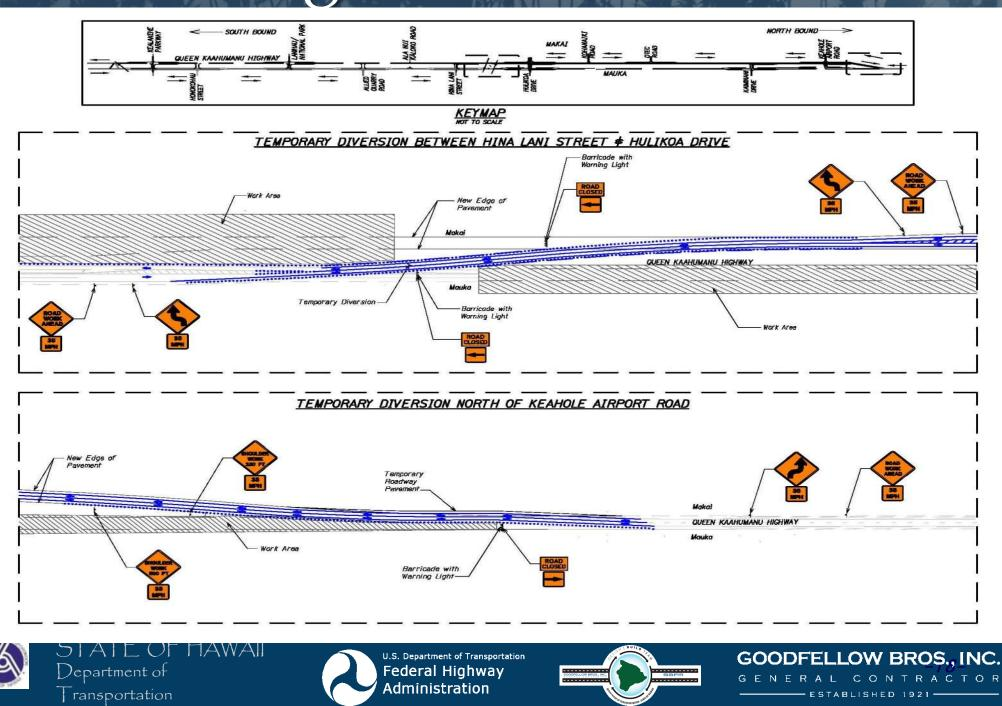
STATE OF HAWAII Department of Transportation





GOODFELLOW BROS., INC.

Stage 3 Diversions





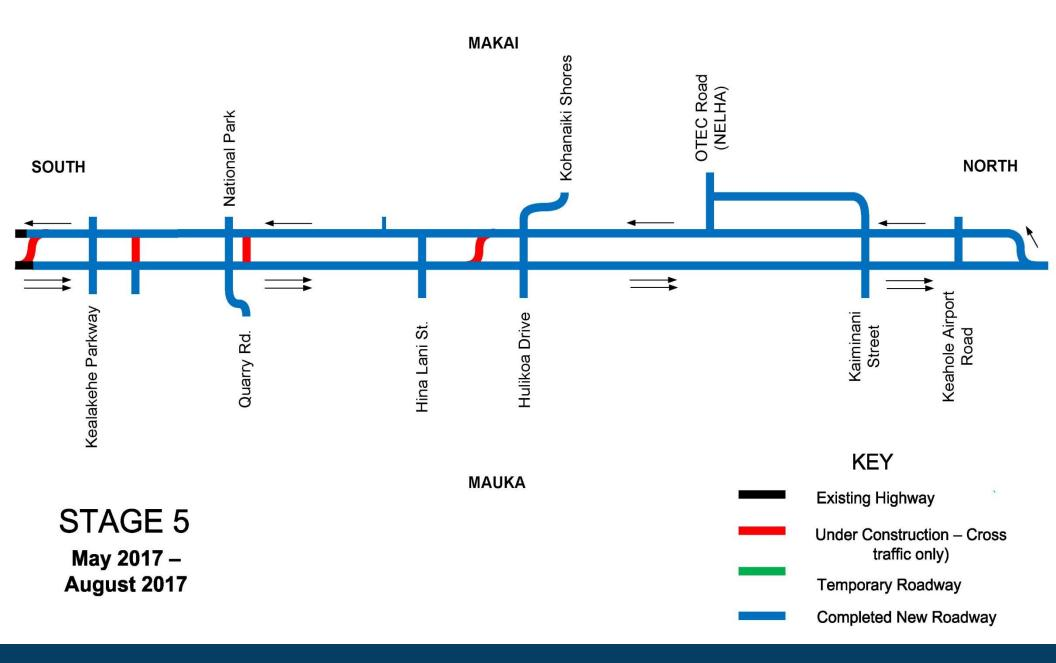


STATE OF HAWAII Department of Transportation





GOODFELLOW BROS., INC.





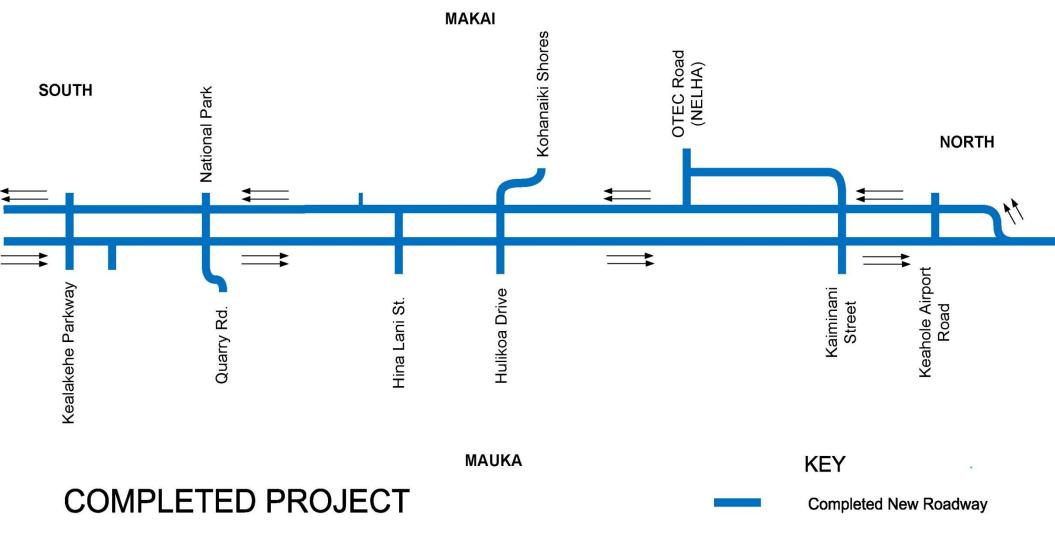
STATE OF HAWAII Department of Transportation





GOODFELLOW BROS., INC.

E N E R A L C O N T R A C T O R
ESTABLISHED 1921



September 2017



STATE OF HAWAII Department of Transportation





GOODFELLOW BROS., INC.

Roadside Memorials

- HDOT and the project team are attempting to identify the families associated with memorials in the project right of way.
- Please assist us in identifying contact information for the families.
- Memorials will be removed and stored by HDOT staff on Friday, September 18th









August 25, 2015 **GOODFELLOW BROS., INC.** GENERAL CONTRACTOR ESTABLISHED 1921

Roadside Memorials

Milepost 94.8





Milepost 93.4





STATE OF HAWAII Department of Transportation





August 25, 2015 **GOODFELLOW BROS., INC.** GENERAL CONTRACTOR ESTABLISHED 1921

Milepost 95.9



Milepost 97.5



Ongoing Public Information Program

- Queen Ka'ahumanu Website
- 24 Hour Hotline
- Changeable Message Signs
- Community Meetings as Needed











www.buildqueenk.com

ANNOUNCEMENTS

Queen Ka'ahumanu Highway Widening - Phase 2

MAPS

24 Hour Hotline (888) 440-7988

Home

HOME

Highway Widening Phase 2

Kealakehe Parkway to Keahole Airport Road Project No. NH-019-1(38)R

The goal of this design-build project is to improve traffic flow from Keahole Airport Road to Kealakehe Parkway. This 5.2 mile section of the Queen Ka'ahumanu Highway will be widened from the existing two lanes to four lanes. New coordinated traffic signals will be installed at all intersections with left-turn access to or from the highway.



CONTACT US

Project Updates



HDOT BEGIN ARCHAEOLOGICAL DATA RECOVERY PHASE

PUBLIC INFORMATION MEETING NO. 3 Nov 10, 2011

ROADSIDE MEMORIALS

Traffic Control



Select the following link for information on the currently planned traffic control and construction stages.

CLICK HERE to view Construction and Traffic Control Stages.

Project Schedule



The State Department of Transportation currently expects to be able to issue construction Notice to Proceed by August or September of 2015. Construction is expected to be completed within twenty-four months.

A more detailed progress schedule will be posted to this web page following issuance of Notice to Proceed for construction.



STATE OF HAWAII Department of Transportation





GOODFELLOW BROS., INC.

Project hotline (888) 440-7988

- Hot Line Answered 24/7
- General Inquiries and Concerns
- Goodfellow Bros. is committed to one working day response to concerns expressed on the website or hotline.
- In Emergencies CALL 911 not the Hot Line!











Questions

CONTACT US AT

www.buildqueenk.com

OR Call the Hotline at: 1-888-440-7988

MAHALO!











STABLISHED 1921